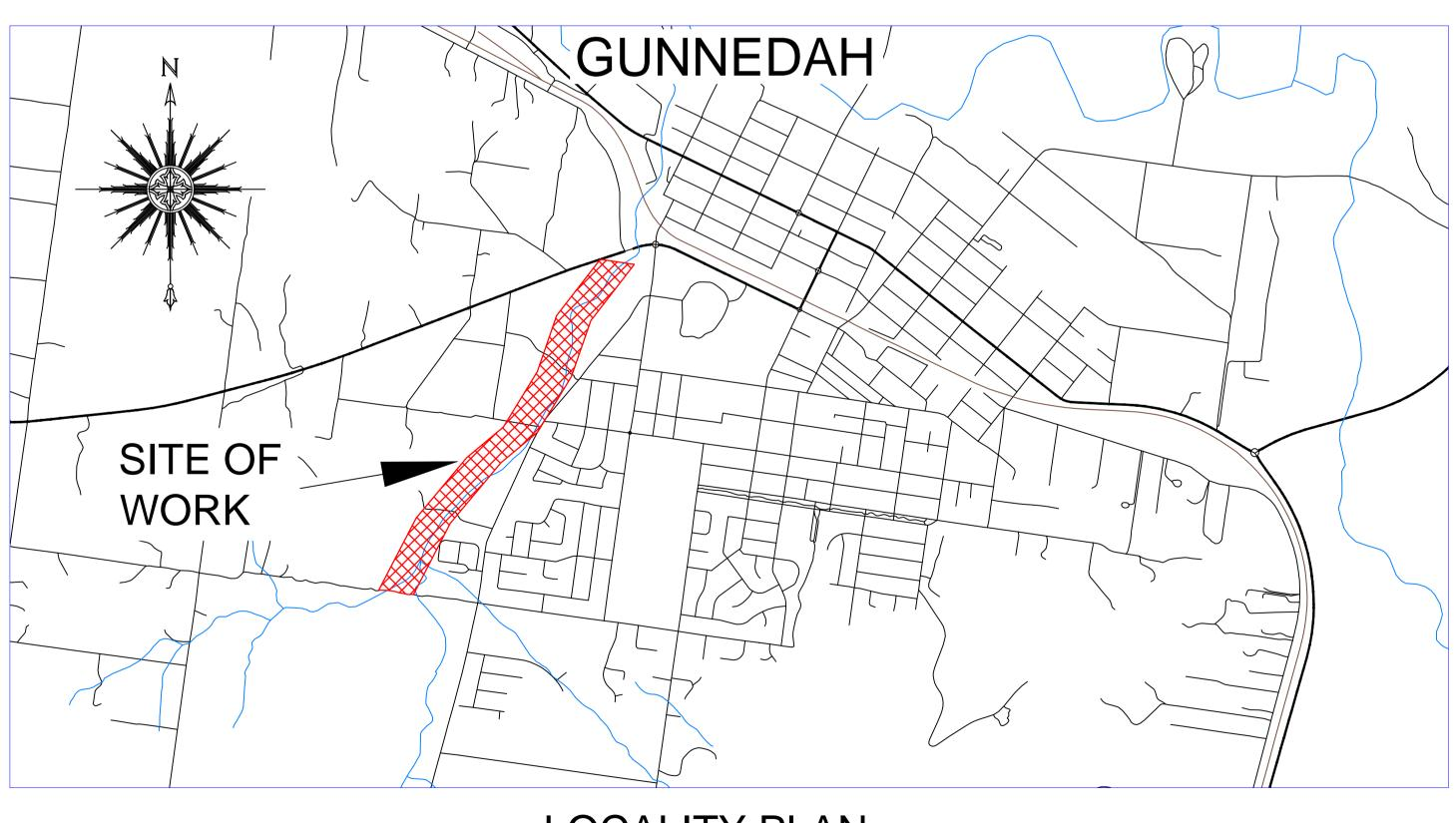


## GUNNEDAH SHIRE COUNCIL BLACKJACK CREEK RIPARIAN CORRIDOR & CHANNEL RECONSTRUCTION



LOCALITY PLAN

REVISIONS						
	3	02.12.2016	DB	ISSUED FOR TENDER	MB	
	2	26.11.2016	DB	ISSUED FOR TENDER	MB	
	1	19.11.2016	DB	ISSUED FOR REVIEW	MB	
	REV.	DATE	BY	DESCRIPTION	CHK.	

COVERSHEET

:	GUNNEDAH SHIRE COUNCIL

Design Completed:

**BLACKJACK CREEK RIPARIAN CORRIDOR & CHANNEL RECONSTRUCTION** 

CONSTRUCTIVE SOLUTIONS PTY. LTD. PO Box 1498 Tamworth NSW 2340 Australia Tel: (02) 6762 1969 Fax: (02) 6762 1969 Email: admin@constructivesolutions.com.au www.constructivesolutions.com.au

Plan Size: 201201-001 TENDER **A1** 02.12.2016

SHEET NUMBER	DESCRIPTION
201201-001	COVER SHEET
201201-002	SHEET INDEX
201201-003	OVERALL SITE PLAN
201201-004	EXISTING CONDITIONS & TEST BORE PLAN SHEET 1
201201-005	EXISTING CONDITIONS & TEST BORE PLAN SHEET 2
201201-006	EXISTING CONDITIONS & TEST BORE PLAN SHEET 3
201201-007	EXISTING CHANNEL LONGITUDINAL SECTION & TYPICAL SECTIONS
201201-008	PLAN & LONGITUDINAL SECTION CH 50.000 - CH 725.000
201201-009	PLAN & LONGITUDINAL SECTION CH 725.000 - CH 1400.000
201201-010	PLAN & LONGITUDINAL SECTION CH 1400.000 - CH 1984.870
201201-011	DRAINAGE LONGITUDINAL SECTIONS 1
201201-012	DRAINAGE LONGITUDINAL SECTIONS 2
201201-013	DRAINAGE LONGITUDINAL SECTIONS 3
201201-014	CROSS SECTIONS CH 50.000 - CH 300.000
201201-015	CROSS SECTIONS CH 325.000 - CH 550.000
201201-016	CROSS SECTIONS CH 575.00 - CH 650.000
201201-017	CROSS SECTIONS CH 675.000 - CH 750.000
201201-018	CROSS SECTIONS CH 775.000 - CH 850.000
201201-019	CROSS SECTIONS CH 875.000 - CH 950.000
201201-020	CROSS SECTIONS CH975.000 - CH 1175.000
201201-021	CROSS SECTIONS CH 1200.000 - CH 1375.000
201201-022	CROSS SECTIONS CH 1400.000 - CH 1625.000
201201-023	CROSS SECTIONS CH 1650.000 - CH 1850.000
201201-024	CROSS SECTIONS CH 18750.000 - CH 1950.000
201201-025	BALMORAL ACCESS PLAN & LONGITUDINAL SECTION CH 0.000 - CH 175.000
201201-026	BALMORAL ACCESS PLAN & LONGITUDINAL SECTION CH 175.000 - CH 349.445
201201-027	RIPARIAN RESTORATION ZONE - SHEET 1
201201-028	RIPARIAN RESTORATION ZONE - SHEET 2
201201-029	RIPARIAN RESTORATION ZONE - SHEET 3
201201-030	CONSTRUCTION NOTES

REVISIONS	3	02.12.2016	DB	ISSUED FOR TENDER	MB
REVIS	2	26.11.2016	DB	ISSUED FOR TENDER	MB
	1	19.11.2016	DB	ISSUED FOR REVIEW	MB
	REV.	DATE	BY	DESCRIPTION	CHK.

SHEET INDEX

GUNNEDAH SHIRE COUNCIL

BLACKJACK CREEK RIPARIAN CORRIDOR & CHANNEL RECONSTRUCTION

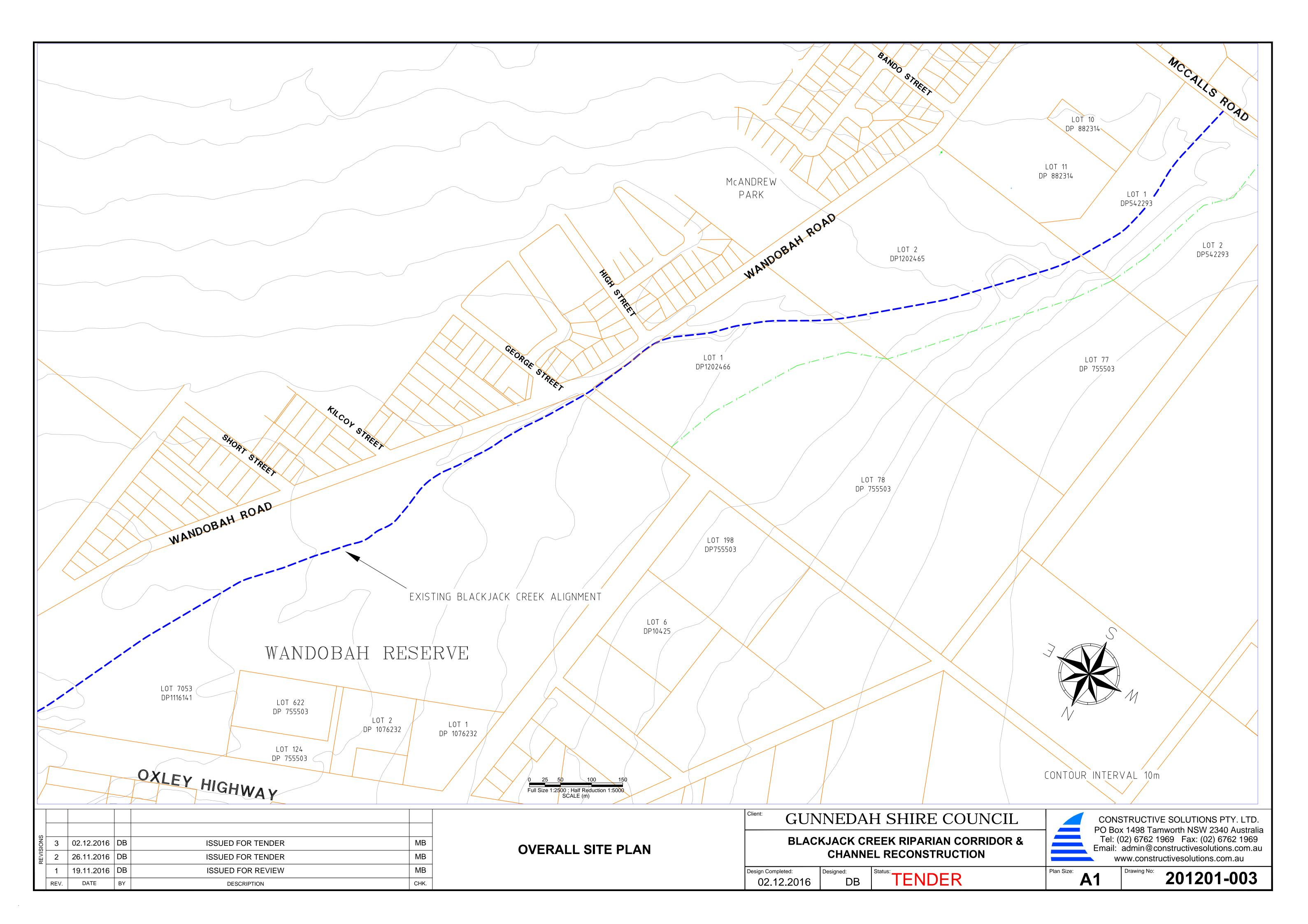


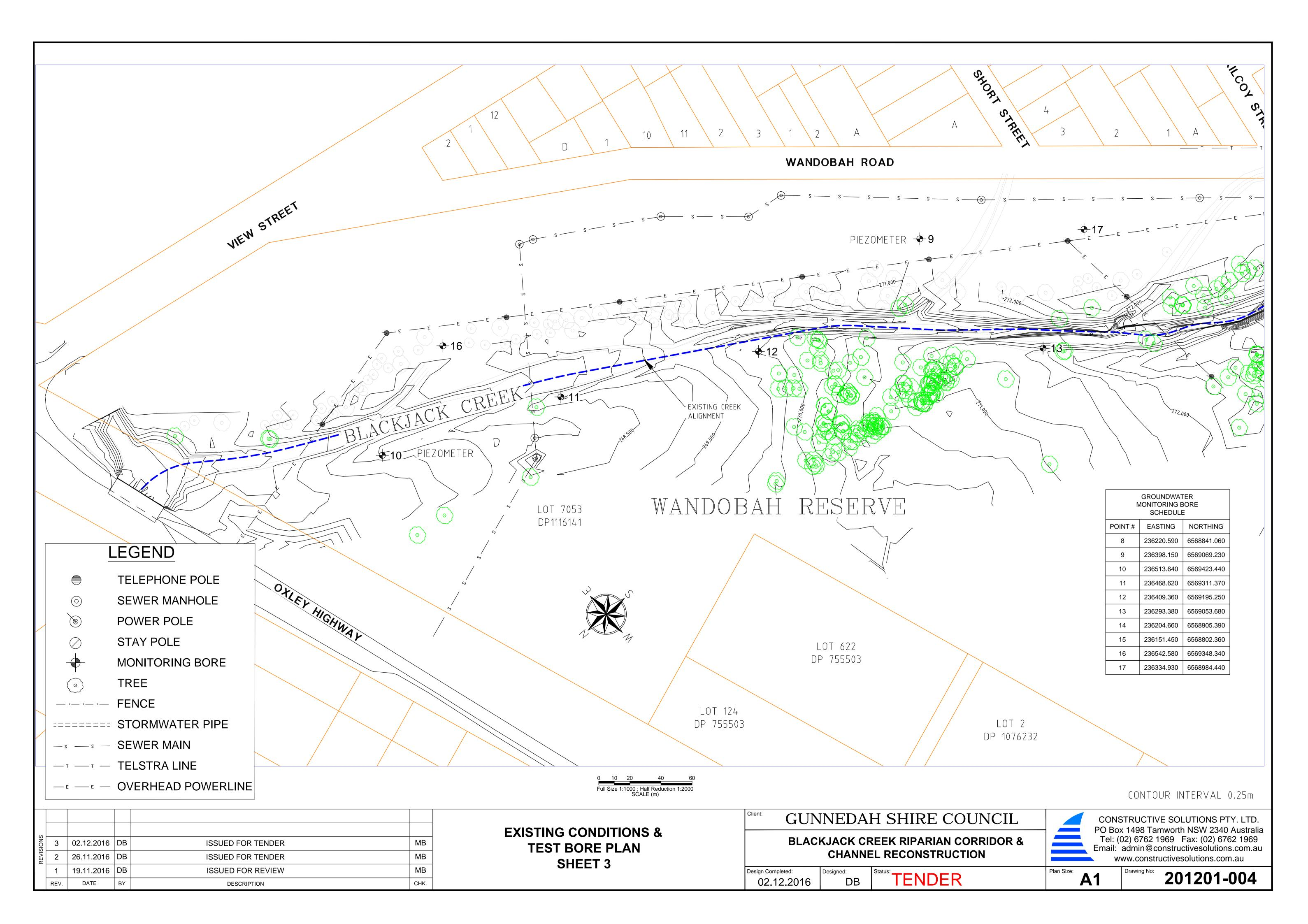
Design Completed:
Designed:
Designed:

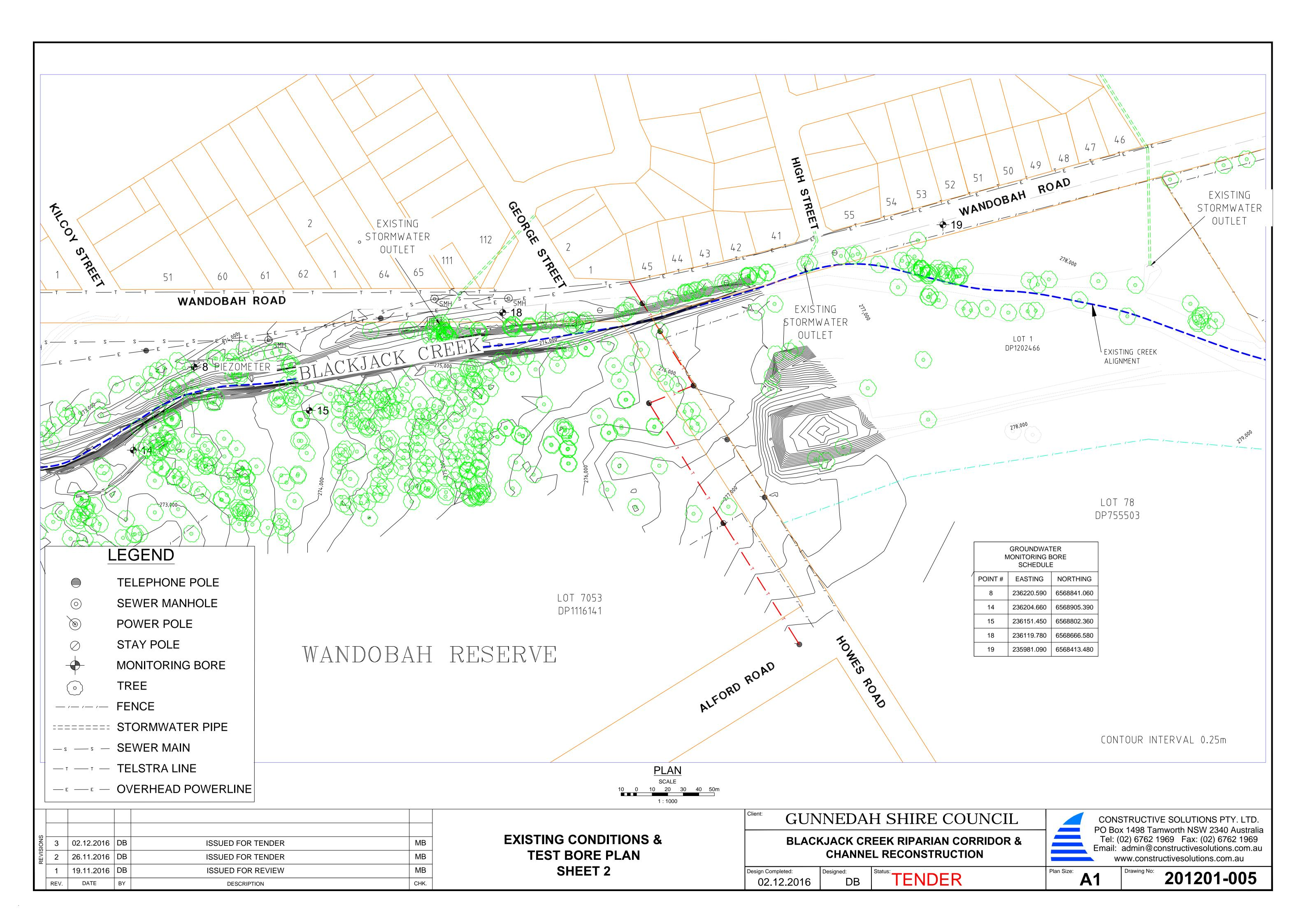
TENDER

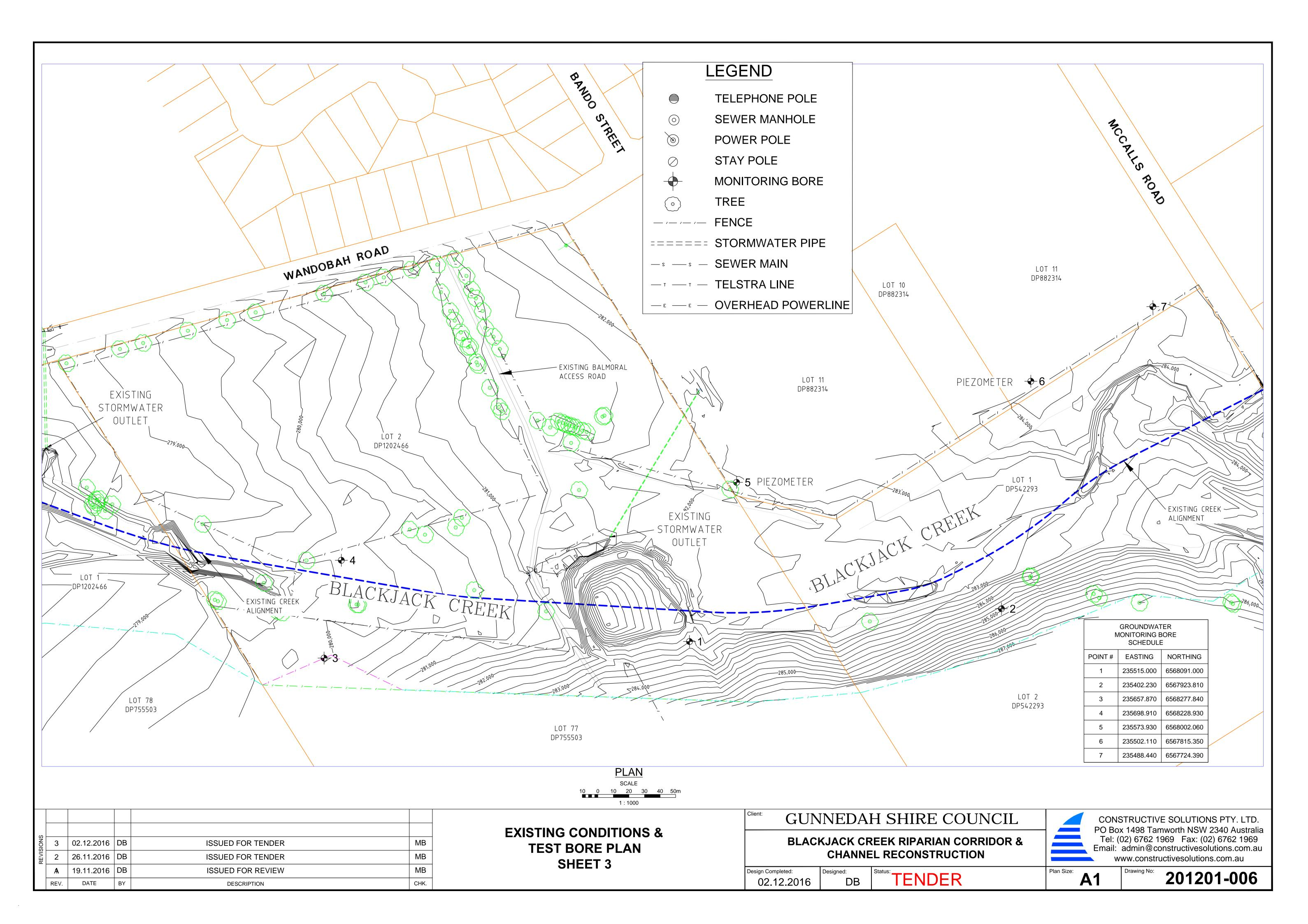
A1

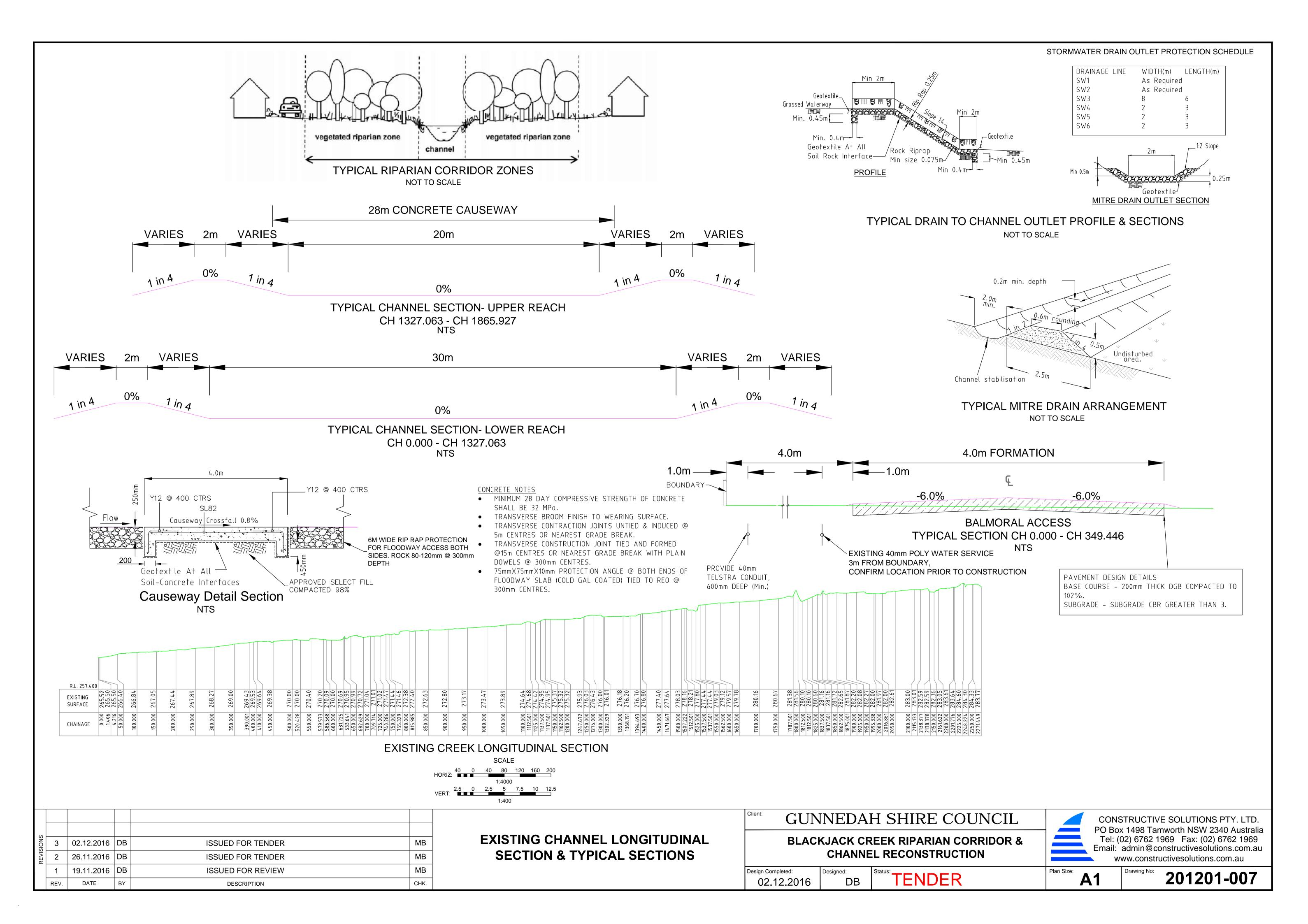
201201-002

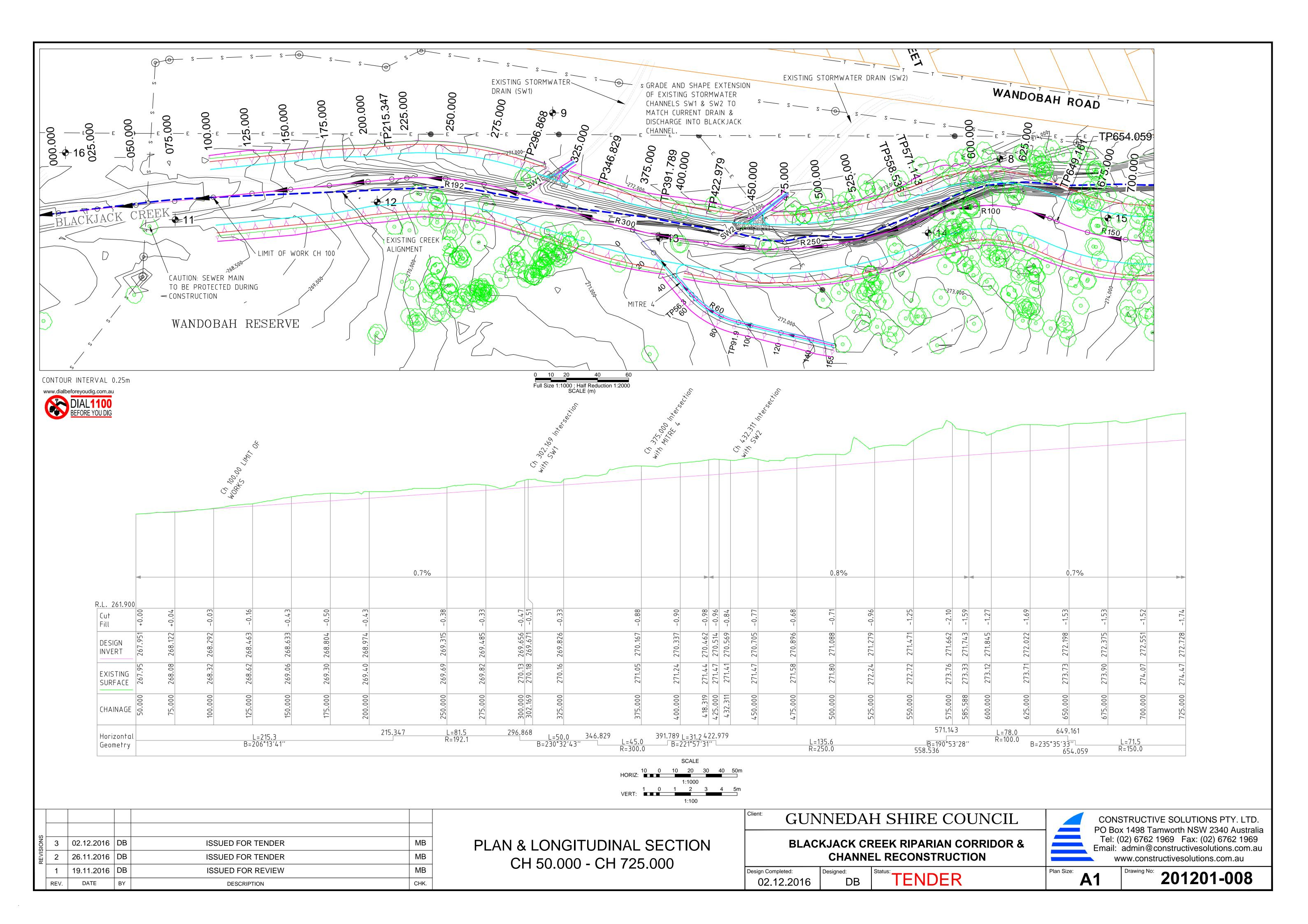


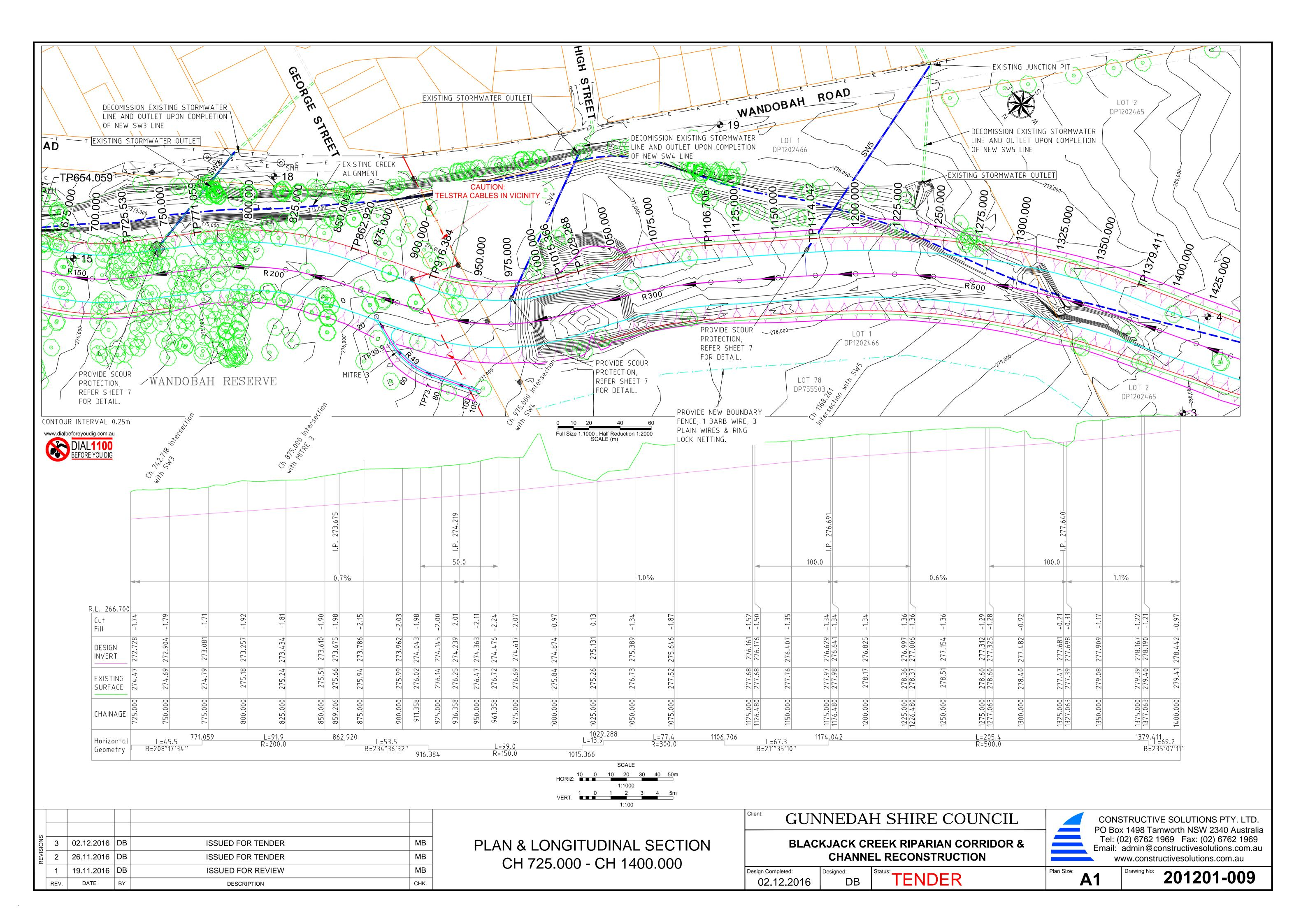


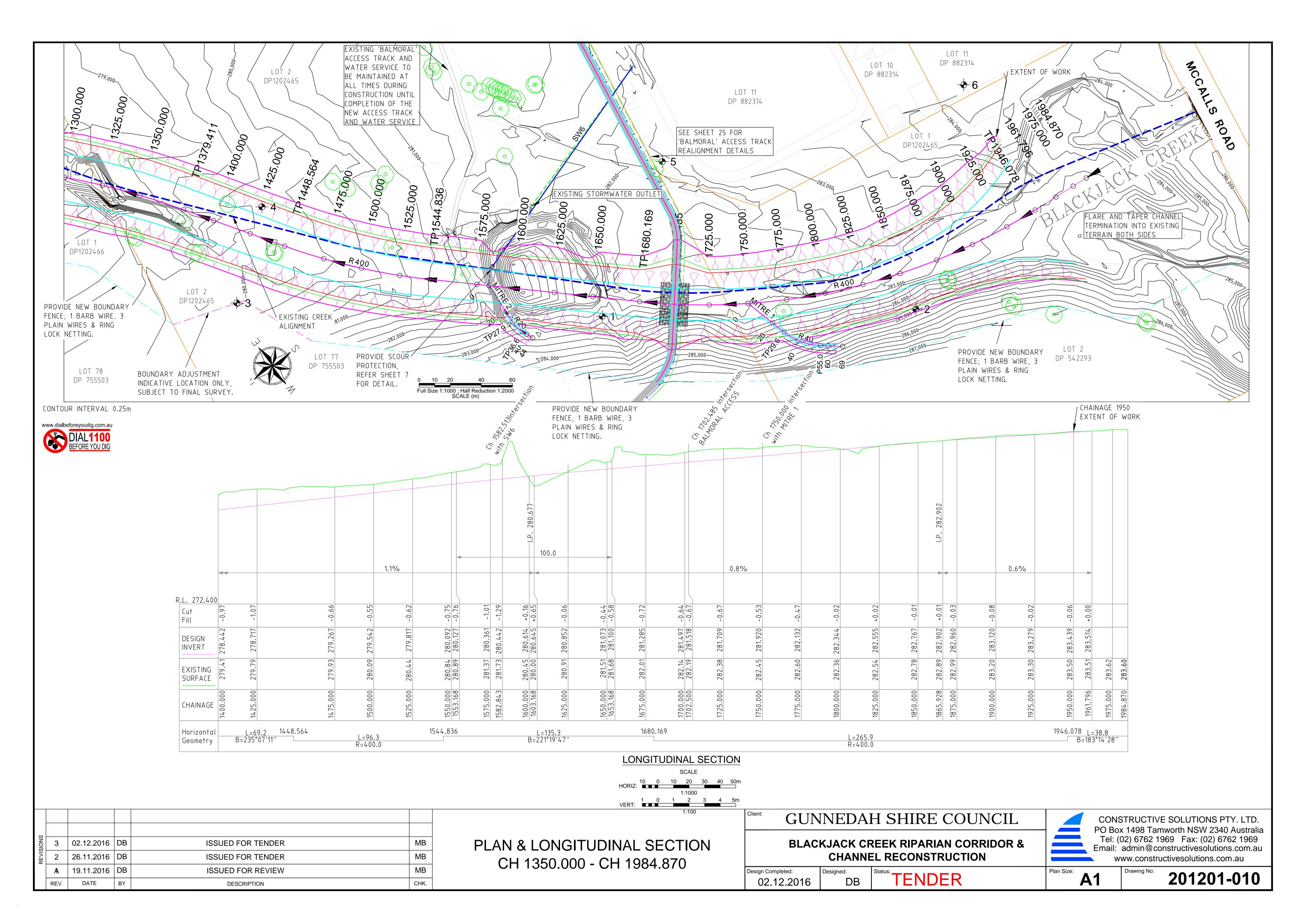










































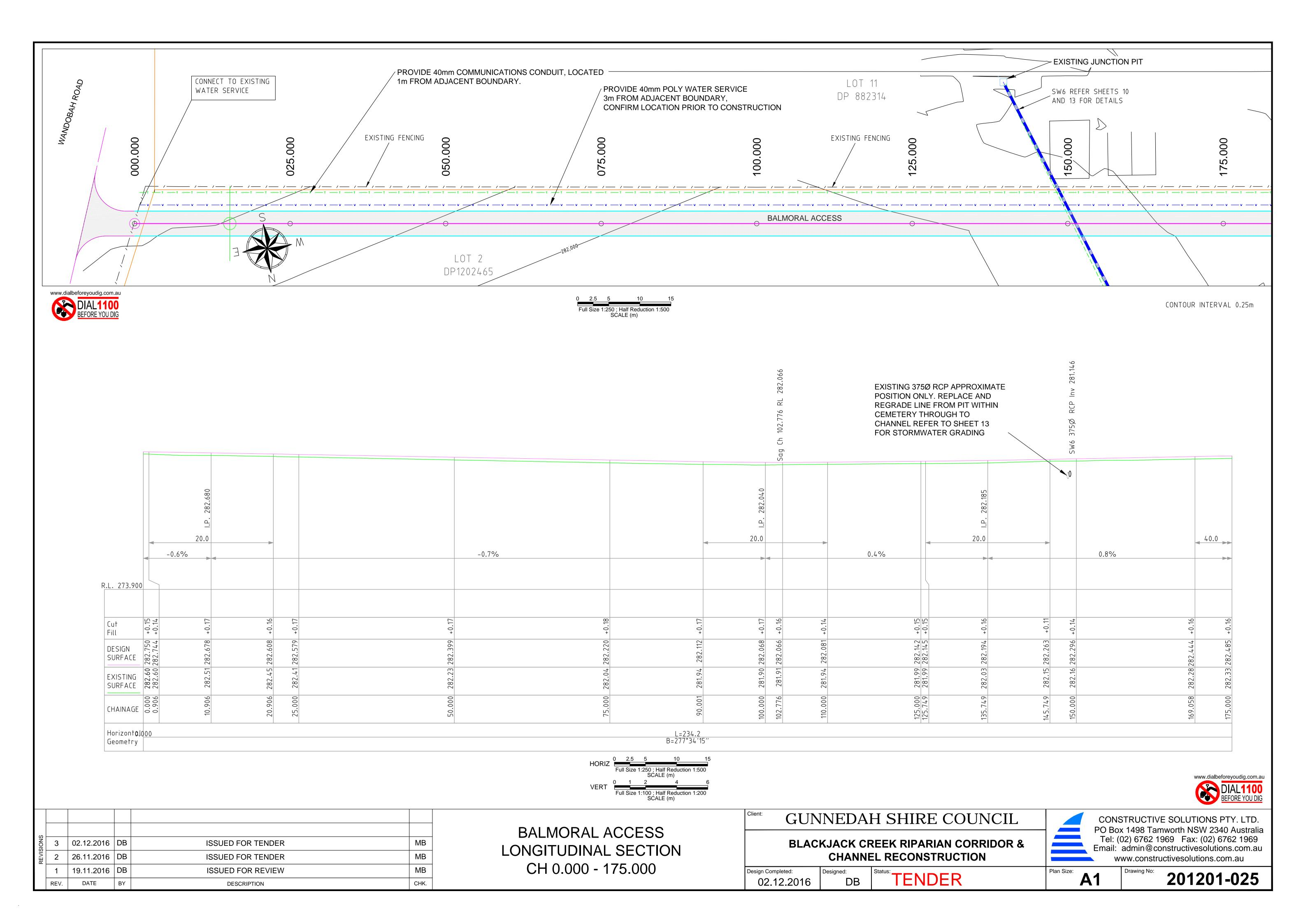




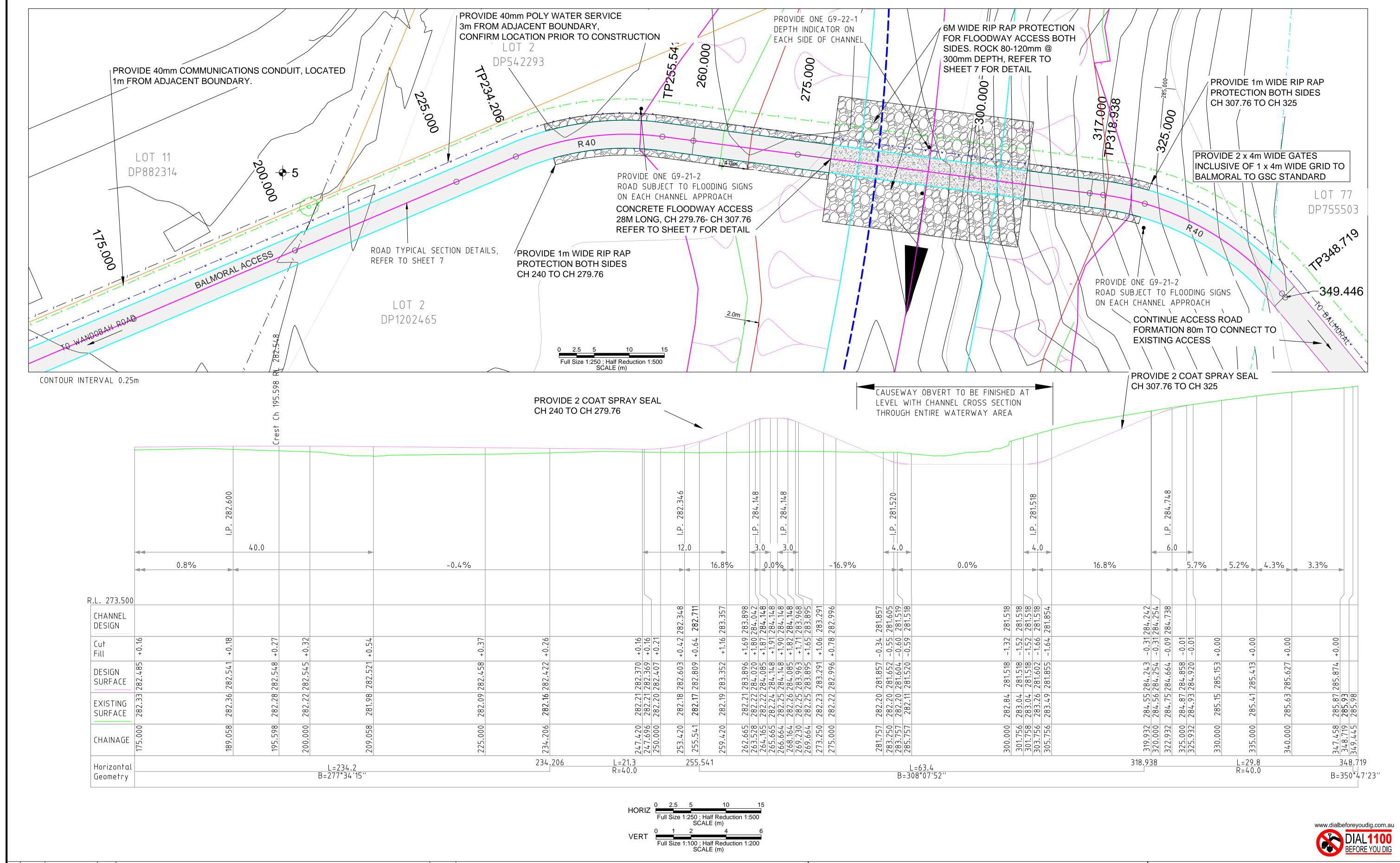








| σεομετιλ | σ=320 4 λ 52 | σ=711 24 | σ=320 4 λ 52 | σ=411 24 | σ=611 24 |



BALMORAL ACCESS LONGITUDINAL SECTION CH 175.000 - 349.445

Client:	GUNNEDAH SHIRE COUNCIL

Designed:

## BLACKJACK CREEK RIPARIAN CORRIDOR & CHANNEL RECONSTRUCTION

PO Box Tel: (( Email: W

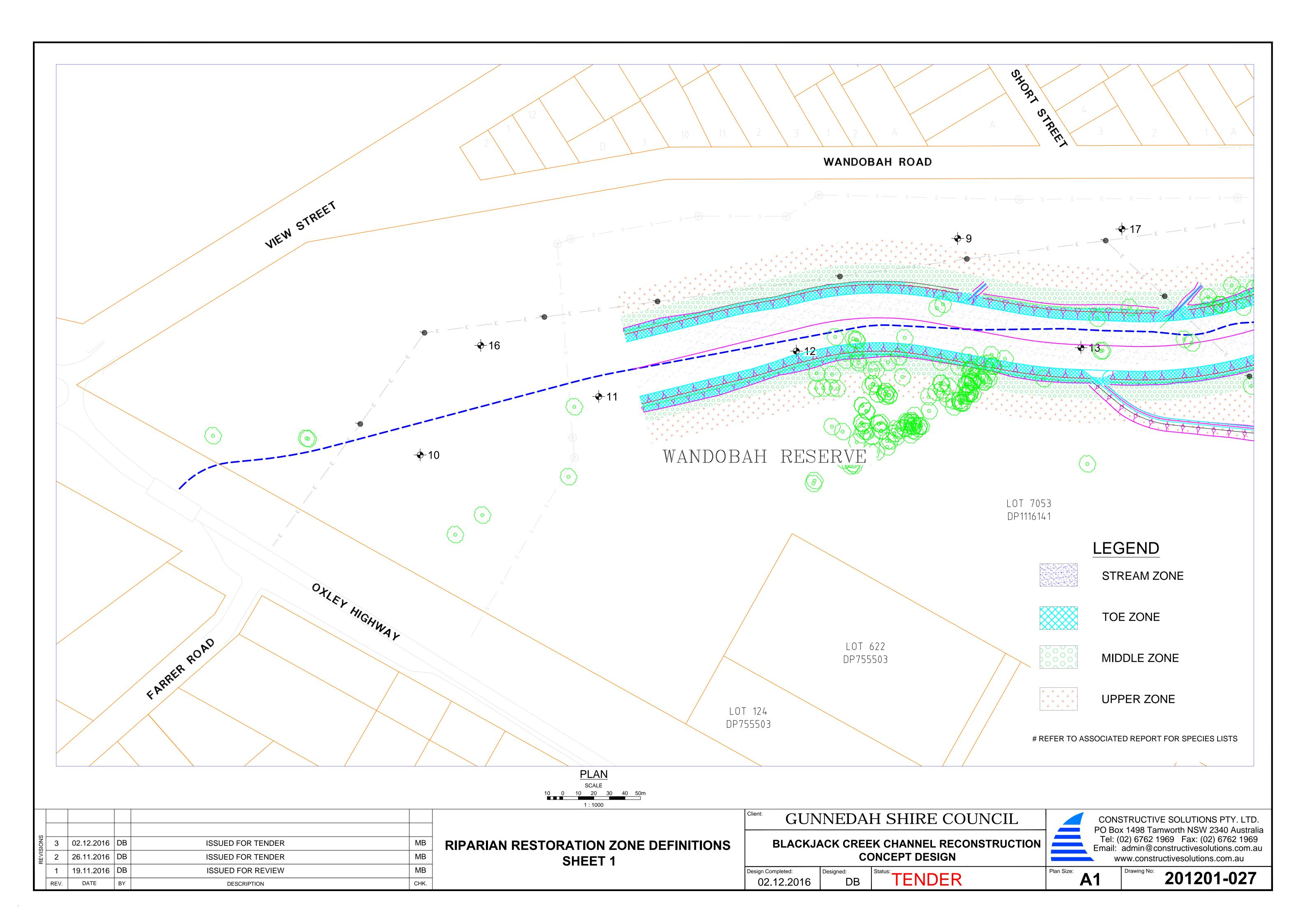
CONSTRUCTIVE SOLUTIONS PTY. LTD.
PO Box 1498 Tamworth NSW 2340 Australia
Tel: (02) 6762 1969 Fax: (02) 6762 1969
Email: admin@constructivesolutions.com.au
www.constructivesolutions.com.au

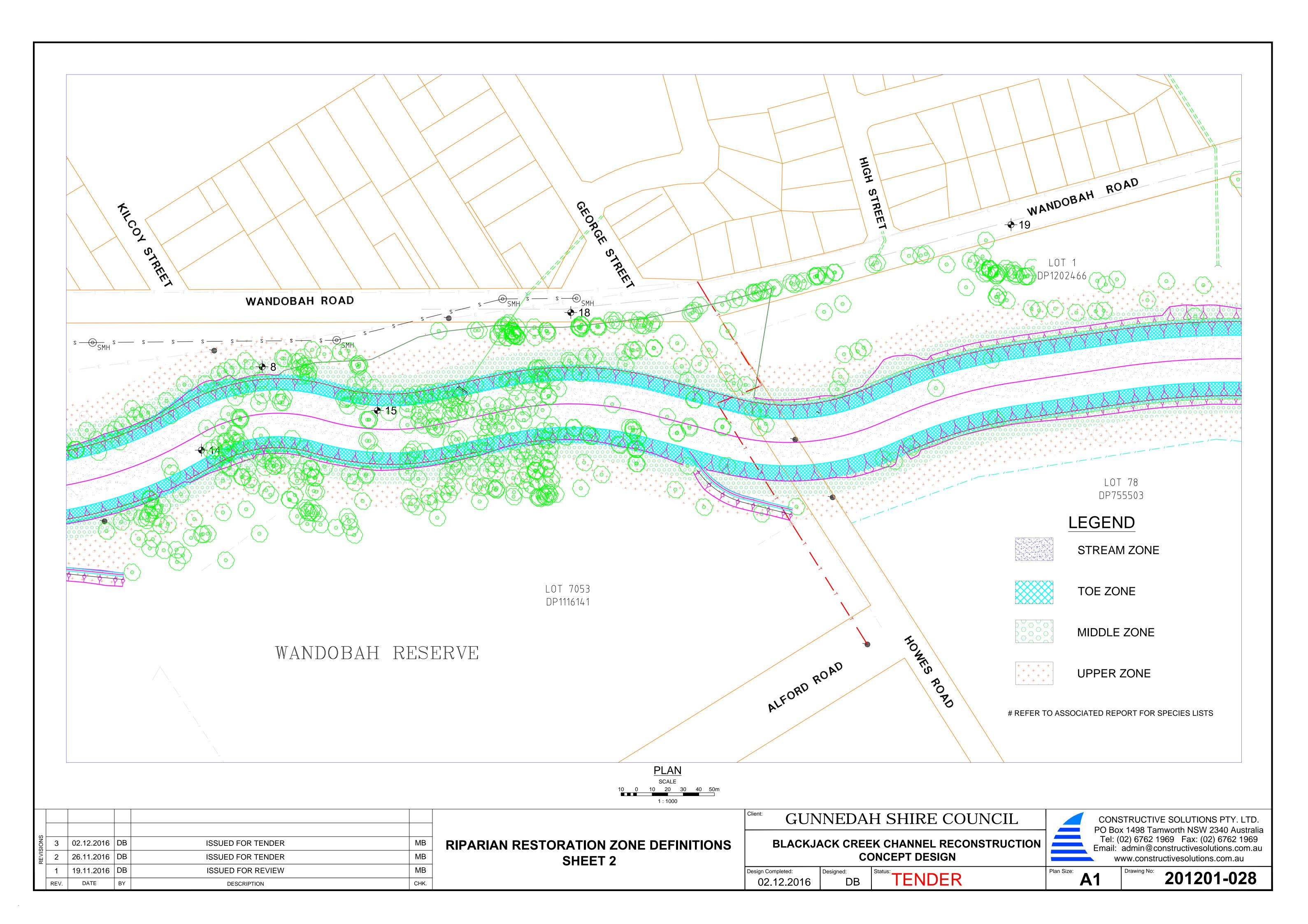
Design Completed: 02.12.2016

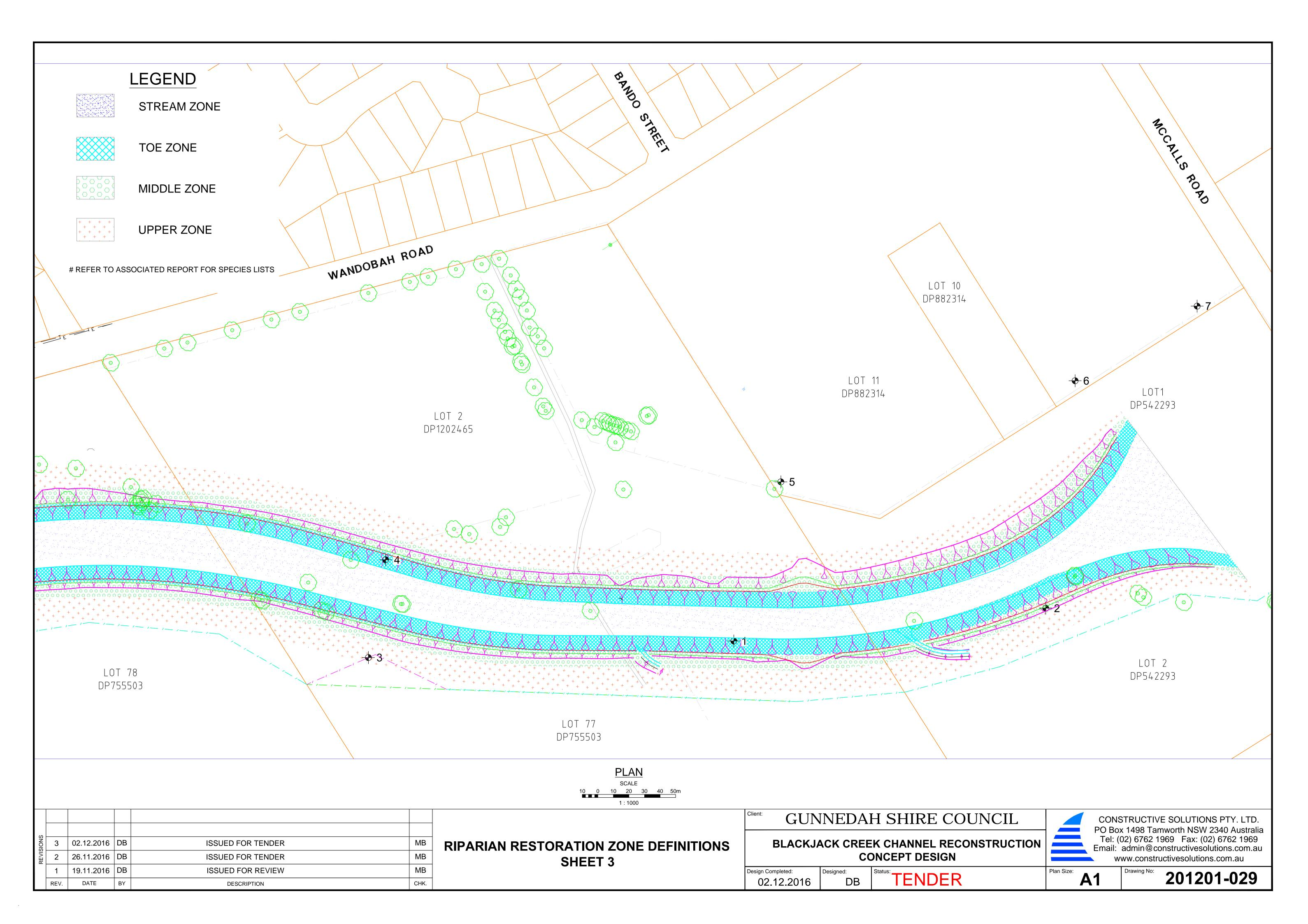
TENDER

A1 Drawing No:

201201-026







## GENERAL CONSTRUCTION NOTES

- 1. ALL WORKS SHALL BE CARRIED OUT IN ACCORDANCE WITH THE SPECIFICATIONS INCLUDED IN THE CONTRACT DOCUMENTATION.
- 2. WHERE ANY NOTES PROVIDED IN THIS DRAWING SET CONTRADICT THE SPECIFICATIONS, THE REQUIREMENTS OF THE SPECIFICATIONS SHALL PREVAIL.
- 3. NOTWITHSTANDING THE EXTENT OF WORKS SHOWN ON THE DRAWINGS THE CONTRACTOR SHALL UNDERTAKE ALL NECESSARY CONSTRUCTION REQUIRED TO ENABLE FINSIHED WORKS TO COMPLY WTH THE INTENT OF THE DRAWINGS, THE CLIENT, LOCAL AUTHORITIES &/OR RMS.
- 4. SERVICES / UTILITIES SHOWN ON THE PLANS ARE BASED ON SURVEY INFORMATION &/OR DIAL BEFORE YOU DIG (DBYD) INFORMATION AND ARE TO BE CONSIDERED AS INDICATIVE ONLY. THE CONTRACTOR IS TO SATISFY THEMSELVES AS TO THE EXACT POSITION OF EXISITING SERVICES / UTILITIES.
- 5. PRIOR TO THE COMMENCEMENT OF CONSTRUCTION THE CONTRCTOR SHALL LOCATE AND LEVEL ALL EXISITING SERVICES / UTILITIES AND SHALL MAKE ALL NECESSARY ARRANGEMENTS WITH THE RELEVANT AUTHORITIES TO RELOCATE OR ADJUST SERVICES / UTILITIES AS NECESSARY.
- 6. SETTING OUT OF THE WORKS SHALL BE UNDERTAKEN BY SUITABLLY EXPERIENCED PERSONNEL.
- 7. THE CONTRACTOR SHALL NOT ENTER UPON OR DO ANY WORK WITHIN ANY LAND WITHOUT PRIOR WRITTEN PERMISSION FROM THE LANDOWNER.
- 8. THE CONTRACTOR SHALL MAINTAIN ALL SERVICES AND ALL WEATHER ACCESS AT ALL TIMES TO ADJOINING PROPERTIES.
- 9. REMOVAL OF UNSUITABLE MATERIAL IS SUBJECT TO APPROVAL FROM THE SUPERINTENDENT &/OR PROJECT VERIFIER.
- 10. SURPLUS EXCAVATED MATERIAL SHALL BE PLACED WHERE DIRECTED BY THE SUPERINTENDENT &/OR PROJECT VERIFIER.
- 11. SERVICE CONDUITS SHALL BE LAID DURING SUBGRADE CONSTRUCTION / PREPARATION AFTER THE RELEVANT AUTHORITIES HAVE DETERMINED POSITIONS. (WHERE APPLICABLE).
- 12. ALL NEW WORKS SHALL TRANSITION SMOOTHLY TO EXISITING CONDITIONS.
- 13. THE CONTRACTOR SHALL SUPPLY WORK-AS-EXECUTED ENGINEERING DRAWINGS AND CO-ORDINATES TO THE SUPERINTENDENT &/OR PROJECT VERIFIER AT COMPLETION OF THE WORKS.

## ENVIRONMENTAL COMPLIANCE NOTES

- 1. FOR ENVIRONMENTAL COMPLIANCE REQUIREMENTS REFER TO THE REVIEW OF ENVIRONMENTAL FACTORS REPORT PREPARED BY CONSTRUCTIVE SOLUTIONS DATED NOVEMBER 2013.
- 2. NO WORKS ARE TO COMMENCE UNTIL THE APPROVED EROSION AND SEDIMENT CONTROL MEASURES HAVE BEEN IMPLEMENTED.
- THE CONTRACTOR SHALL CLEAR THE SITE BY REMOVING ALL RUBBISH, REDUNDANT FENCING, OUT HOUSES, CAR BODIES ETC WITH DISPOSAL AT A LICENCED LANDFILL FACILITY. THE CONTRACTOR SHALL NOT DISPOSE OF ANY DEBRIS BY BURNING.
- 4. THE CONTRACTOR SHALL MAINTAIN ADEQUATE DUST CONTROL MEASURES THROUGHOUT THE DURATION OF THE PROJECT.
- 5. FELLED TREES SHALL BE SALVAGED FOR REUSE AS WOOD CHIPP FOR SITE REHABILITATION. NON-SALVAGEABLE MATERIAL SUCH AS STUMPS AND ROOTS SHALL BE DISPOSED OF AT A LICENCED LANDFILL FACILITY.

REVISIONS					
	3	02.12.2016	DB	ISSUED FOR TENDER	MB
	2	26.11.2016	DB	ISSUED FOR TENDER	MB
	1	19.11.2016	DB	ISSUED FOR REVIEW	MB
	REV.	DATE	BY	DESCRIPTION	СНК.

GUNNEDAH SHIRE COUNCIL

BLACKJACK CREEK RIPARIAN CORRIDOR & CHANNEL RECONSTRUCTION

CONSTRUCTIVE SOLUTIONS PTY. LTD.
PO Box 1498 Tamworth NSW 2340 Australia
Tel: (02) 6762 1969 Fax: (02) 6762 1969
Email: admin@constructivesolutions.com.au
www.constructivesolutions.com.au

Design Completed: Designed: Status: Design DB

TENDER

Plan Size: